Part 2: Stratford-on-Avon District

1. The current situation

Overview

The District of Stratford-on-Avon covers a large rural area, adjoining the counties of Worcestershire, Gloucestershire, Oxfordshire and Northamptonshire, and the Metropolitan Borough of Solihull. In the north of the district, there are strong links with the West Midlands conurbation and larger urban centres such as Redditch, Solihull, Warwick, and Leamington. The landscape varies from the Heart of England Forest in the northwest of the district, to the floodplains of the Rivers Arrow and Avon to the 800 square miles of the Cotswolds Area of Outstanding Natural Beauty in the southeast.

The principal town of Stratford-upon-Avon has a small resident population compared to many other market towns, but it accommodates a substantial number of visitors every year. Before the 2020 pandemic, this historic town was attracting <u>2.7million</u> <u>trips per year</u> (including 2.5million day trips).

Tourism is therefore a key part of the local economy. However, the district is also



home to major bicycle and car companies (Pashley Cycles in Stratford-upon-Avon and Jaguar Land Rover and Aston Martin Lagonda at Gaydon) as well as businesses and training facilities associated with agriculture such as Morton Morrell College and University of Warwick Wellesbourne Campus (previously Horticultural Research Institute) and headquarters of NFU Mutual near Stratford. The rural nature of the area, an older population and the significant influx of visitors present challenges for active travel in the wider district.

However, there are some opportunities to support more walking, and to some extent cycling, within the towns (particularly in

combination with public transport) as well as considerable opportunities to promote and develop walking and cycling as part of a rural leisure 'offer', for residents as well as visitors.

Population and health

There were 134,725 residents in the Stratford-on-Avon District at the <u>2021 Census</u>. This is a significant increase in numbers (11.8%) from 2011, and much higher than England (6.6%). Only a small proportion of people actually reside in the town of Stratford-upon-Avon, which had a built-up area population of <u>28,120 in 2021</u>. There are several smaller towns and villages and a fairly dispersed rural population.

Table S1: Population of principal built-up areas in Stratford-on-Avon District

Town	Population (Census 2021)
Stratford-upon-Avon	28,120
Southam	8,110
Wellesbourne	7,020
Alcester	6,425
Studley	6,040
Shipston-on-Stour	5,850
Bidford-on-Avon	5,825

At the <u>2021 Census</u>, the average (median) age in Stratford-on-Avon District was 48, a 2-year increase from 2011, and considerably older than the England average of 40. This reflects an ageing local population and in-migration of retirees. The District is less diverse than more urban areas within Warwickshire; the proportion of 'White British' people was 95.5% in 2021, substantially higher than 77% in the wider West Midlands (metropolitan area and shire counties) and slightly above the 89.1% for Warwickshire.

The <u>2021 Census</u> asked residents to rate their own health on a scale of 'very good' to 'very bad'. In Stratford-on-Avon District, 85.8% of residents described their health as 'good' or 'very good', similar to the overall figure for Warwickshire of 82.2%.

Data from the Active Lives Adult Survey (Sport England) shows that 69.8% of adults (aged 18+) in Stratford-on-Avon District are physically active (undertaking the minimum recommended activity of 150 minutes of moderate intensity equivalent physical activity per week). This compares to 67.1% in Warwickshire and 67.3% in England. 65.1% of Stratford-on-Avon District adults are classified as overweight or obese (where BMI is greater than or equal to 25kg/m2). This compares with 66.2% for Warwickshire and 63.8% for England. The NHS National Child Measurement Programme shows that 31.5% of Stratford-on-Avon District children in Year 6 are overweight or obese, compared to 36% in Warwickshire and 37.8% in England.

Travel patterns

Whereas the 2021 Census provides reliable data about population, the information collected on travel patterns needs to be considered with caution due to:

- Responses being collected during the coronavirus (COVID-19) pandemic.
 Restrictions on travel ended later in 2021.
- Increase in home working.
- Smaller numbers due to people on furlough, temporarily not working
- Confusion over whether the Census question guidance was followed; some people may have provided travel information for the last time they worked, or they may have answered based on their behaviours on Census Day.
- 2011 results included those aged 16-74 in employment, whereas the 2021 Census included people aged 16 and over in employment.

Travel to work data from both 2011 and 2021 is therefore described below.

In 2011, driving a car or van was the most popular mode of travel for commuting to work by Stratford-on-Avon District residents (67.8% of the working population aged 16-74 years). 3.8% of the working population used public transport to get to work. For a largely rural area, Stratford-on-Avon District had good levels of walking and cycling in the 2011 Census; 10.4% of people walked to work and 2.2% cycled. 10% worked mainly at or from home.

In 2021, driving a car or van remained popular but the numbers and proportions were affected by the pandemic: 47.4% of the working population aged 16 years and over, travelled to work by car or van. 1% of the working population used public transport to get to work, 6.8% of people walked to work and 1.2% cycled. 39.5% worked mainly at or from home.

Car ownership increased slightly in Stratford-on-Avon District between 2011 and 2021. 11.1% of households did not own a car or van in 2021, compared with 12.8% in 2011. 51.5% owned 2 or more cars and vans compared with 50% in 2011.

<u>Travel habits</u> from the Active Lives Adult Survey (Sport England) showed:

- 14% of Stratford-on-Avon District adults walk for travel at least three days per week. This is similar to 13.6% in Warwickshire and just under the 15.1% in England.
- 1.3% of Stratford-on-Avon District adults cycle for travel at least three days per week, compared to 1.6% in Warwickshire and 2.3% in England. (2019/20)

Road safety

Table S2: Road traffic collisions between January 2016 and December 2020, involving pedestrians and cyclists, Stratford-on-Avon District

Year Pedestrian casualties		Cyclist casualties			Total				
rear	Fatal	Serious	Slight	Total	Fatal	Serious	Slight	Total	TOtal
2016	1	9	12	22	2	9	30	41	63
2017	2	8	15	25	1	7	20	28	53
2018	3	16	15	34	0	15	26	41	75
2019	2	11	21	34	0	5	11	16	50
2020	0	8	10	18	0	5	15	20	38
Total	8	52	73	133	3	41	102	146	279

The number of pedestrian and cyclist casualties in Stratford-on-Avon District fluctuated between 2016 and 2020, although 2020 saw a substantial decrease in pedestrian casualties. Overall collision numbers are fairly low, and therefore some caution is needed when analysing the data.

There is no clear pattern regarding the time of year of pedestrian and cyclist collisions over the 5 years, although for cyclists, there were less collisions in the winter months. In terms of time of day, there were slightly more collisions involving pedestrians and cyclists between 8am-9am in the morning, and in the afternoon from 12pm to 7pm. 80% of all pedestrian and cyclist collisions were during hours of daylight.

The majority of pedestrian and cyclist collisions occurred away from crossings. Most pedestrian collisions did not occur at junctions, but over half of all cyclist collisions were at junctions.

Fortunately the number of collisions in Stratford-on-Avon District is generally low. Figures S1 to S3 map the locations of collisions in Stratford-upon-Avon, Henley-in-Arden and Bidford-on-Avon between 2016 and 2020. This information has been used to focus on specific areas and to support the LCWIP proposals for future infrastructure to improve road safety outcomes. In addition to these walking, wheeling and cycling schemes, road safety intelligence will be used to identify and implement specific casualty reduction schemes at locations with a significant history of injury collisions.

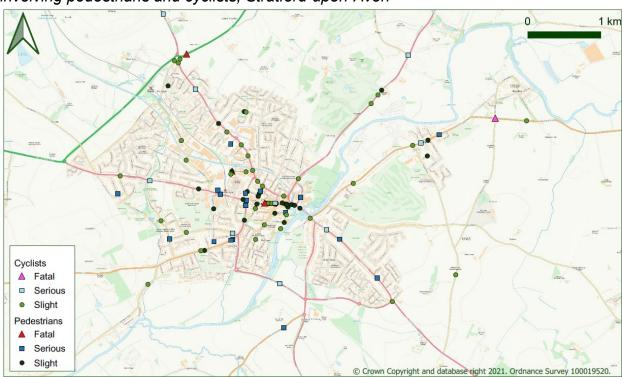


Figure S1: Road traffic collisions between January 2016 and December 2020 involving pedestrians and cyclists, Stratford-upon-Avon

Figure S2: Road traffic collisions between January 2016 and December 2020 involving pedestrians and cyclists, Henley-in-Arden





Figure S3: Road traffic collisions between January 2016 and December 2020 involving pedestrians and cyclists, Bidford-on-Avon

Physical barriers

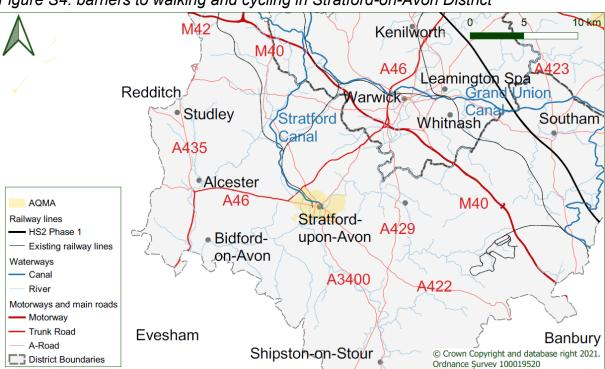


Figure S4: barriers to walking and cycling in Stratford-on-Avon District

Figure S4 shows the main barriers to walking and cycling movements within the District of Stratford-on-Avon; main roads and motorways; rivers and canals; and railways, including HS2. These barriers can cause community severance and 'funnel' pedestrians and cyclists (and motor traffic) into a limited number of crossing points. Figure S4 also shows the Stratford Air Quality Management Area (AQMA) which covers the whole town and some surrounding areas.

Specific problems in Stratford-on-Avon District are:

- River Avon this has limited crossing points and historic bridges where
 pedestrians and cyclists share narrow carriageways with motor traffic.
 Specific pinch points include bridges on the B4085 at Bidford-on-Avon,
 Welford-on-Avon, A4390 Seven Meadows Road (Stratford), A3400 Clopton
 Bridge (Stratford) and Hampton Lucy.
- M40 which runs Northwest to southeast across the District
- A435 which presents a barrier to travelling west in the Studley, Alcester and Bidford-on-Avon areas
- A46 on the north side of Stratford-upon-Avon
- HS2 which cuts across routes between Southam and Stratford-upon-Avon

Some physical barriers also present opportunities in terms of providing linear corridors, for example the Stratford Canal towpath.

Warwickshire County Council is working in partnership with National Highways and HS2 to try and reduce the impact of road and rail barriers, to identify safe interfaces with walking, cycling and horse-riding routes and seek appropriate investment through National Highways Designated Funds and HS2 Road Safety Fund.

The built-up area of Stratford-upon-Avon and a short section of the A435 through Studley are designated as Air Quality Management Areas (AQMAs) in response to high levels of nitrogen dioxide.

More detailed assessment of barriers within individual settlements has been undertaken for the <u>South Warwickshire Local Plan</u>. This information is used to grade potential development sites on a 5-point scale between best and poorest connectivity.

Existing facilities and networks

The towns and villages in the Stratford-on-Avon District area are connected by a network of main roads and local streets managed by Warwickshire County Council. The A435 forms part of the Major Road Network (MRN). The District is traversed by

the M40 motorway which is part of the <u>Strategic Road Network</u> (SRN) managed by National Highways (Area 9). The SRN includes the A46 and a short section of M42.

Warwickshire County Council is progressing the following major highway projects:

- A3400 Birmingham Road corridor: various junction and crossing improvements and wider cycle tracks, between A46 Bishopton Roundabout, Maybird shopping centre, Regal Road roundabout and Guild Street. Phase 1, completed in 2022, includes a segregated cycle track.
- West of Shottery Relief Road (WRR): this supports the West of Shottery development, and links Evesham Road and Alcester Road. New footways and cycle provision will be included along certain sections of this route. Some sections are currently under construction.
- South Western Relief Road (SWRR): connecting the A3400 Shipston Road to the B4632 Campden Road and beyond to the Western Relief Road. There will be cycle and pedestrian facilities on some sections.
- A439 Stratford Warwick Road: measures to reduce road traffic collisions including changes to speed limit and extension of footway/ creation of cycle track.

Other highway schemes and junction improvements are being provided as part of new developments including the new villages at Meon Vale and Long Marston Airfield south of Stratford-upon-Avon.

Table S3: footway hierarchy, Warwickshire

Category	Description			
Prestige Walking Zones	 The main pedestrianised shopping streets within the main urban centre 			
Primary Walking Routes	 Urban centre shopping streets with greater than 30 shops Main shopping street in local town centres with greater than 20 shops 			
Secondary Walking Routes	 More than 5 shops Entrance to schools Entrance to Hospitals Entrance to large supermarkets Outside transport interchanges 			
Link Footways	 Local shops/ retail premises Religious meeting places Industrial estates Residential homes or care homes 			
Local Access Footways	Predominantly residential streetsLow usage rural footways			

In terms of existing walking provision, the public rights of way network and signed trails provide good leisure opportunities, but there are intermittent footways between many settlements.

Footways are categorised (see Table S3) in order to prioritise maintenance by the local highway authority. Maintenance of public rights of way is managed separately as the majority of routes are not surfaced. The level of maintenance and type of surfacing on public rights of way depends on a number of factors including location and level of use, as well as the type of user rights specified in the definitive map and statement.

In the towns and village centres, there is good pavement provision and street lighting. 20mph limits have been introduced in selected areas including the villages of Tanworth-in-Arden and Fenny Compton. A temporary 20mph limit in Stratford-upon-Avon town centre, introduced in 2020 during the Covid-19 pandemic, remains in place. Stratford-upon-Avon town centre benefits from 'pedestrian priority' on Henley Street and large areas of pedestrian space and paths on both sides of the River Avon, with two connecting footbridges: the Tramway Bridge and Lucy's Mill Bridge, which has stepped access.

The total length of dedicated cycling infrastructure in Stratford-on-Avon District is approximately 33 miles. This includes disused railway lines (5 miles along the Stratford Greenway and 3 miles of Lias Line) but excludes the signed on-road sections of National Cycle Network routes which make up a further 142 miles.

The National Cycle Network routes in Stratford-on-Avon District comprise:

- NCN41 (Bristol Rugby): connecting Learnington and Warwick to Stratford and Rugby. The majority of this is on road, but there is a traffic-free section along the towpath of the Grand Union Canal at Long Itchington. It will be realigned to the newly completed section of Lias Line in future.
- NCN 5 (Birmingham Oxford): connecting Redditch to Stratford via Studley and Wilmcote, and Stratford to Banbury via Long Marston and Shipston-on-Stour. This includes traffic-free sections on the Stratford Canal (between Wilmcote and Stratford) and the Stratford Greenway.
- NCN 48 (Stow-on-the-Wold Shipston-on-Stour) connecting the Gloucestershire towns of Stow-on-the-Wold and Moreton-in-Marsh with Shipston-on-Stour and Bishop's Itchington. A section of on-road signed route near Southam has recently been downgraded by Sustrans, leaving a gap between Bishop's Itchington, Southam and Long Itchington (where the former NCN Route 48 connected with NCN Route 41).

Other cycling infrastructure is focussed within the town of Stratford-upon-Avon (see Figure S5) and is a mixture of on-carriageway cycle lanes, shared use footways/ cycle tracks adjacent to main roads and shared use paths through open spaces. The quality of existing cycle routes is mixed and there are some key gaps, most notably across the River Avon. There are short sections of shared use footways/ cycle tracks in Studley and Alcester and within new housing developments in Bidford-on-Avon, Meon Vale, Southam, Kineton and Lighthorne Heath/ Gaydon.

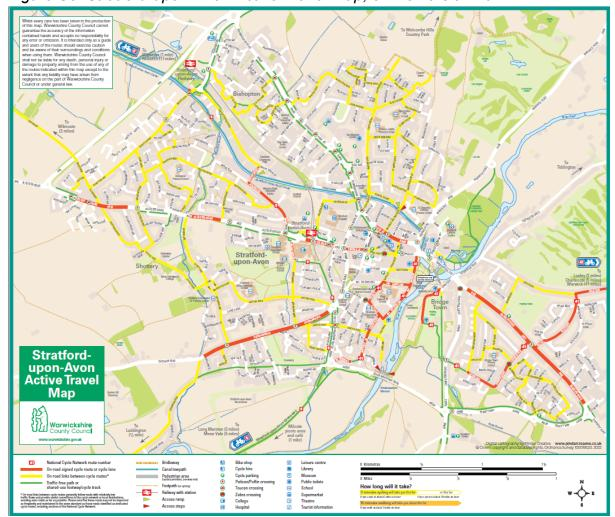


Figure S5: Stratford-upon-Avon Active Travel Map, online version 2022

The Stratford Canal is already available for walking and cycling. The surface condition and towpath widths are variable, and there are steps at many of the access points.

There is currently a reasonable provision of public cycle parking in town centres and railway stations. Secure, long-stay cycle storage at public transport interchanges is important in ensuring that active travel can form part of longer distance journeys.

There are eleven railway stations within Stratford District, although some are request stops only. There are regular weekday services to Birmingham and Solihull, and a 2-hourly service between Stratford-upon-Avon and London Marylebone via Leamington Spa. The stations vary in terms of accessibility for pedestrians and cycle storage (see Table S3). Improvements are planned for Henley in Arden Station including regeneration of the currently derelict station building.

Table S4: station facilities in Stratford-on-Avon District

Station	Access	Cycle parking
Bearley	Step free access via steep ramp	None
Claverdon	Step free access via steep ramp	None
Danzey (Request Stop)	Step free access to one platform	10 spaces, covered
Earlswood	Step-free access	None
Henley-in-Arden	Step free access to one platform	8 spaces, covered, CCTV
Stratford-upon- Avon Parkway	Step-free	12 spaces, covered, CCTV
Stratford-upon- Avon	Step-free access	80 spaces, covered, CCTV
The Lakes (Request Stop)	Step-free access	None
Wilmcote	Step free access to one platform	10 spaces covered
Wood End (Request Stop)	Stepped access	None
Wootton Wawen (Request Stop)	Step-free access	None

Although there will be no HS2 stations within Warwickshire, Figure S4 shows how the route of HS2 cuts across the eastern side of Stratford-on-Avon District. The permanent rail line will affect many existing public rights of way and the temporary construction traffic will impact on local highways. A key interface is the A423 Ladbroke to Southam, where a new footway and cycle track are being provided to enable safe travel between these areas.

2. Local viewpoints on walking and cycling

LCWIP engagement, 2021

Specific engagement on walking and cycling for this LCWIP took place between May and July 2021. Local people were invited to have their say on infrastructure improvements and there were over 2,000 responses and more than 7,000 'contributions' on the interactive countywide map on the 'Commonplace' online platform. People were asked to identify issues and potential improvements from a list of options (see below) as well as include additional comments:

Table S5: Questions asked in the LCWIP survey, May-July 2021

Issues Are there any problems or issues at this location that you wish to raise?	Improvements How could cycling and walking conditions be improved at this location? (Choose up to 3)
Cycle route needs improving No dedicated cycling route No safe crossing for cyclists Missing section of cycle route Gate or barrier Cycle parking required Poor surface Overgrown trees / plants Pavement is too narrow No safe pedestrian crossing Cyclists riding on pavements Insufficient space for all users Inconsiderate or illegal parking Traffic volume or behaviour Other	Segregated route from traffic and pedestrians Provide a shared footway / cycleway Improve on-road facilities for cycling Reduce traffic speed Reduce traffic volume Close the road to motorised traffic Provide a safe crossing point Reduce waiting time at signals Improve junction for cyclists Create more space for cycling Create more space for pedestrians Improved direction signage Cut back foliage New or improved cycle parking Remove pavement clutter Remove gate / barrier Other

Some of these options have been grouped together and then mapped for local areas – see figures S6 – S11 below which identify locations for walking, cycling and traffic issues around Stratford-upon-Avon, Bidford-on-Avon and Wellesbourne, and along the A435 corridor (Studley and Alcester).

Some of the key local issues identified from the Commonplace engagement were:

 Support for existing 'greenways' (Offchurch Greenway and Stratford Greenway) and proposals to upgrade and extend these as well as create new routes along disused railway lines (Stratford-Shipston along the old tramway and A3400 and Alcester-Evesham along an Avon and Arrow Greenway)

- Need for improved river crossings particularly in Stratford-upon-Avon
- Widespread support for walking and cycling networks in towns and villages
- Lack of footways and cycleways, or very narrow pavements, alongside main roads between towns, villages and key services. Specific examples include:
 - Studley Coughton Alcester: A435, which had 152 'agreements' on Commonplace (the largest number for any comment on the website)
 - Bidford-on-Avon: B439 Stratford Road, between Bidford and health centre (27 'agreements')
 - o Southam Long Itchington: A423
 - Stratford-upon-Avon Tiddington: B4086 Tiddington Road
- Concern over off-road vehicles on byways and bridleways
- Speed of traffic on quiet lanes and through villages for example Bush Heath Road and Butt Lane in Harbury (35 'agreements')

Figure S6: Warwickshire LCWIP Survey: walking issues in Stratford-upon-Avon, Bidford-on-Avon and Wellesbourne

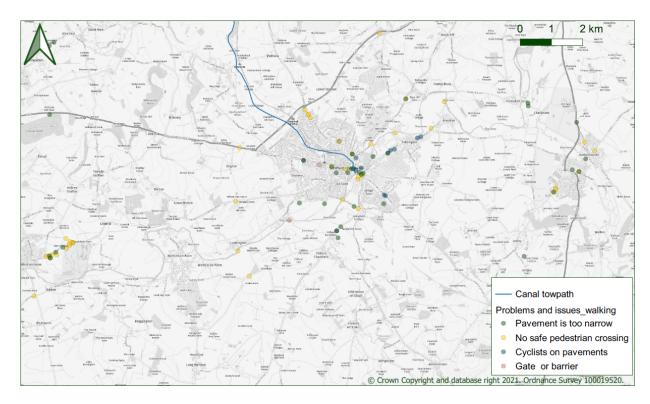


Figure S7: Warwickshire LCWIP Survey: cycling issues in Stratford-upon-Avon, Bidford-on-Avon and Wellesbourne

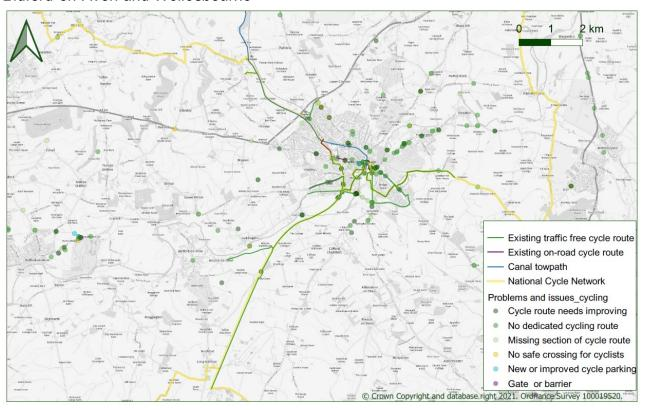
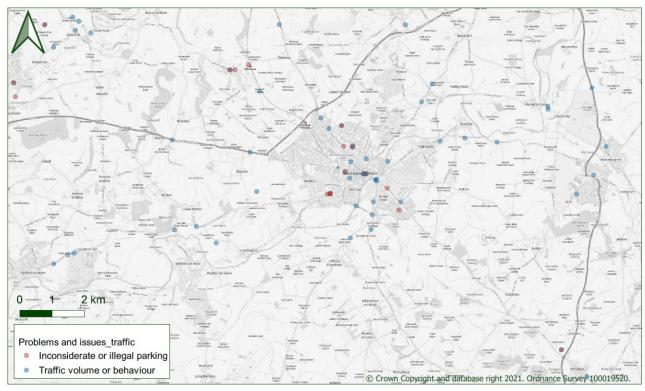


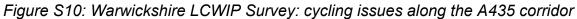
Figure S8: Warwickshire LCWIP Survey: traffic issues in Stratford-upon-Avon, Bidford-on-Avon and Wellesbourne



Problems and issues_walking
Pavement is too narrow
No safe pedestrian crossing
Cyclists on pavements
Gate or barrier

© Crown Copyright and database right 2021. Ordnance Survey 100019520.

Figure S9: Warwickshire LCWIP Survey: walking issues along the A435 corridor





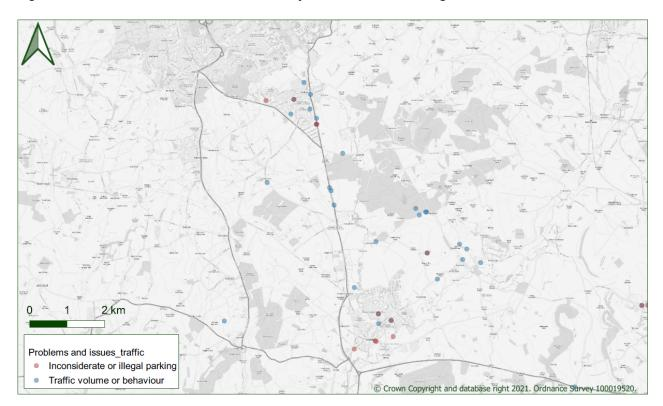


Figure S11: Warwickshire LCWIP Survey: traffic issues along the A435 corridor

The feedback included hundreds of comments in response to the question, 'thinking about walking or cycling, are there any things that work well at this location'. Together with the identification of issues and improvements, this data provided detailed insight into the everyday problems for people on foot and cycle, as well as horse-riders, in Warwickshire. It also set out the aspirations for providing better facilities and highlighted the scale of investment required to encourage more active travel in future. The data was used at a local level to inform the route choices and priorities for the proposed walking and cycling networks, and was shared with other departments at Warwickshire County Council to use as reference for other relevant programmes of work.

In addition to the online survey, more detailed comments and network ideas were received from the Stratford Cycle Forum. Workshops also took place with HS2, the Department for Transport and their consultants regarding walking and cycling interfaces, and specific ideas for the Southam area.

A meeting with Stratford Cycle Forum took place in July 2021 to understand their suggestions in more detail. This helped to refine the local cycling network plans. Figure S12 shows the 18 routes put forward by the Forum.

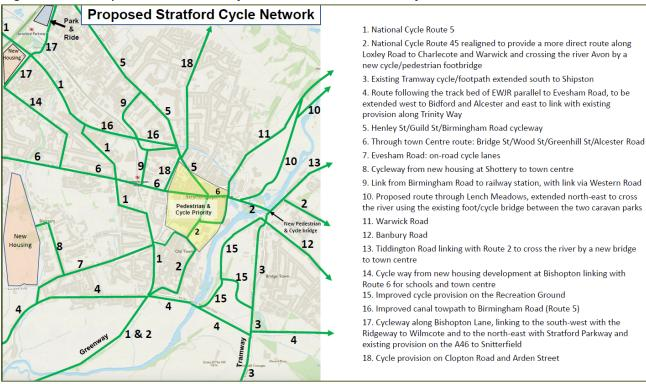


Figure S12: Proposed Stratford Cycle Network, Stratford Cycle Forum, June 2021

In September 2021, the Stratford Cycle Forum identified four key priorities:

- Crossing the River Avon (Routes 2, 3, 4, 12, 13)
- Bridgeway (Routes 11 and 2)
- Bridge Street, Wood Street, Greenhill Street, Alcester Road (Route 6)
- Henley Street, Birmingham Road (Route 5)

LCWIP consultation, 2022

Warwickshire residents and stakeholders were invited to submit comments and complete survey questions on the draft LCWIP for 8 weeks between June and August 2022. People could feedback in a variety of ways including an on Ask Warwickshire, drop-in sessions (Leamington Spa, Stratford-upon-Avon, Rugby, Nuneaton, Coleshill and Atherstone), online webinar and at specific meetings with organisations and individuals.

The consultation was promoted extensively by Warwickshire County Council using a variety of communication channels including emails, bulletins, newsletters, posters, fliers, media releases and social media posts (by the County Council and its partners). The consultation successfully engaged with a wide range of people, reflecting the views of residents and organisations from across the county and beyond. A total of 1031 people responded to the online survey.

Detailed analysis of the consultation feedback was undertaken. Response levels were slightly higher in Stratford-on-Avon District. 30.1% of LCWIP consultation respondents were residents of Stratford-on-Avon District, which compares with 23.1% of Warwickshire residents who actually live in this area.

583 respondents reviewed the plans for walking infrastructure with 177 submitting comments for Stratford-on-Avon District. 71.8% of these agreed or strongly agreed with the walking plans proposed for Stratford-on-Avon District whilst 16.4% disagreed or strongly disagreed.

103 respondents provided more detailed comments, with the most common themes and requests being:

- add to or extend the proposed routes
- criticism of lack of ambition in plans
- support for specific routes
- improve or better maintain existing routes
- ensure all routes are accessible/ inclusive

681 respondents reviewed the plans for cycling infrastructure with 221 submitting comments for Stratford-on-Avon District. 77.1% agreed or strongly agreed with the cycling plans proposed for Stratford-on-Avon District whilst 14.1% disagreed or strongly disagreed.

152 respondents provided more detailed comments, with the most common themes and requests being:

- add to or extend the proposed routes
- support for specific routes
- criticism of lack of ambition in plans
- provide separate lanes/ paths
- ensure safety of routes/ address safety concerns

These survey comments were reviewed in detail and the walking and cycling network plans have been significantly changed to add new routes, extend the proposed routes and provide more connections and links.

People attending the LCWIP drop-in event in Stratford-upon-Avon suggested new routes and improved connections within Stratford-upon-Avon and Shipston-on-Stour. There was support for upgrading the Stratford Greenway and provision of further traffic-free routes in rural areas – including the disused railways near Bidford-on-

Avon and Kineton, the Shipston disused tramway and proposed Avon-Arrow Greenway (since renamed as Two Shires Greenway).

Discussions also took place with National Highways, HS2, Sustrans, Canal and River Trust and Warwickshire Youth Council. Further emails/ detailed submissions relating to the Stratford-on-Avon District area were received from five local residents, Binton Parish Council, Clifford Chambers and Milcote Parish Council, Evesham Town Council, Harvington Parish Council, Offenham Parish Council, Rowington and Lapworth Parish Council, Shipston-on-Stour Town Council, Stratford Cycle Forum, Stratford-on-Avon District Council, Stratford-Upon-Avon Town Council, The Avon and Arrow Greenway Project, Wixford Parish Council and the University of Warwick. Several of the parish/ town councils expressed their support for the Avon and Arrow Greenway project (now renamed as Two Shires Greenway). Other feedback was received from Clean Air Warwickshire, Guide Dogs, Jaguar Land Rover, Transport for West Midlands and the British Horse Society.

Other local feedback

The Neighbourhood Development Plan (NDP) process usually includes intensive community engagement led by the community (mostly parish or town councils). This provides an opportunity to understand local viewpoints on a range of topics, particularly walking and cycling, and to reflect this in local development policies. Once a NDP has been completed, it is submitted to the local planning authority and is subject to an independent examination. Modifications may then be made before the NDP goes to a public referendum. If more than 50% of those voting in the referendum vote "yes", the plan is 'made' and comes into force.

<u>Stratford-on-Avon District NDPs</u> have therefore been used as an additional source of information on local views and policy background for this LCWIP.

3. Stratford-on-Avon Walking Infrastructure Plan

Potential for walking – walking zones

Figures S13 to S20 show 'walking zones'; areas within 2km walking distance of the centres of various towns within Stratford-on-Avon District. (2km equates to just over 1mile and about 25 minutes at a moderate walking speed).

The maps also show key destinations or 'walking trip generators', including sites identified for new housing and employment sites, and existing journey attractors such as schools and colleges, health facilities and railway stations. This provides an indication of how 'walkable' these areas are. Due to the small size of these towns, they are fairly compact and easily 'walkable', with only a few new housing growth areas beyond 2km from the town centres of Bidford-on-Avon, Stratford-upon-Avon and Wellesbourne.

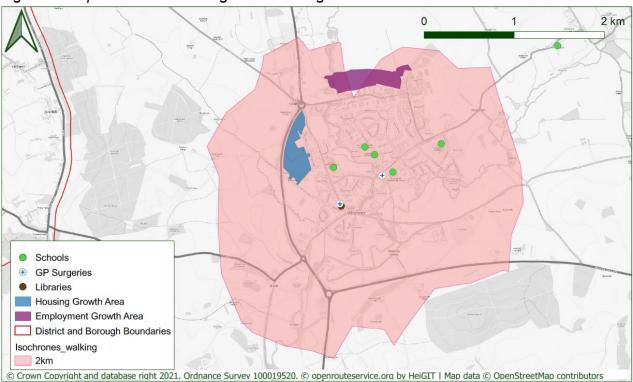


Figure S13: potential for walking: 2km walking zone in Alcester

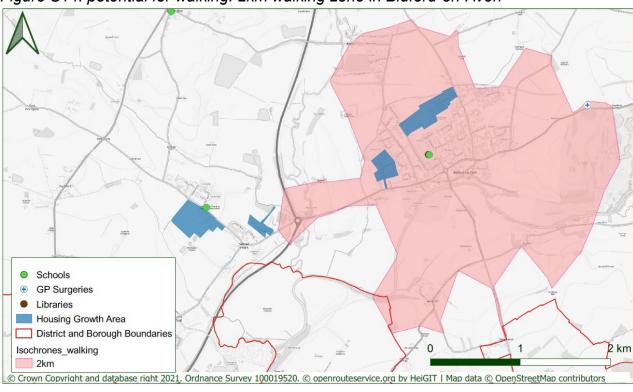
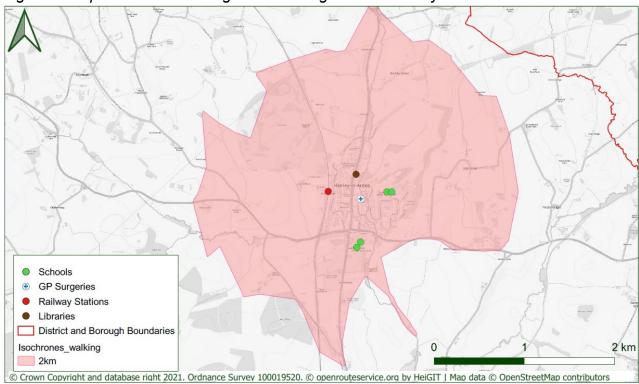


Figure S14: potential for walking: 2km walking zone in Bidford-on-Avon





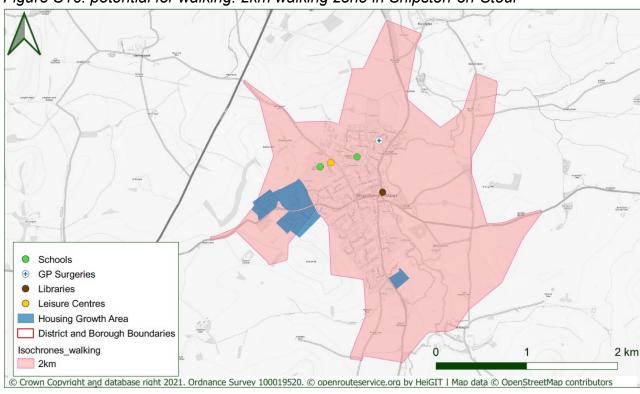
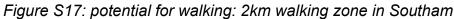
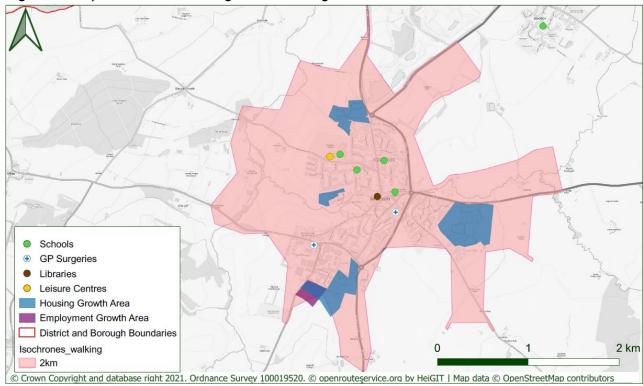


Figure S16: potential for walking: 2km walking zone in Shipston-on-Stour





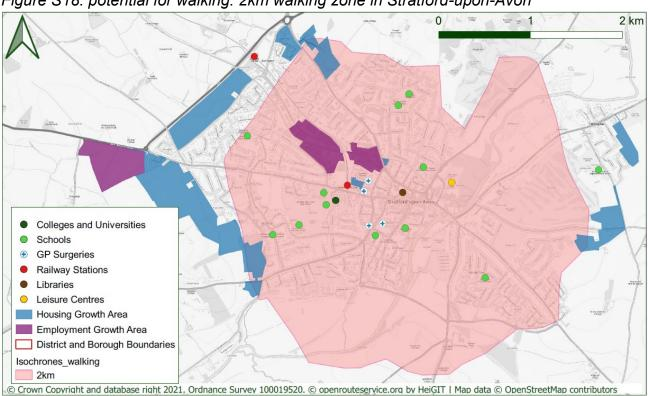
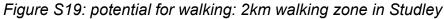
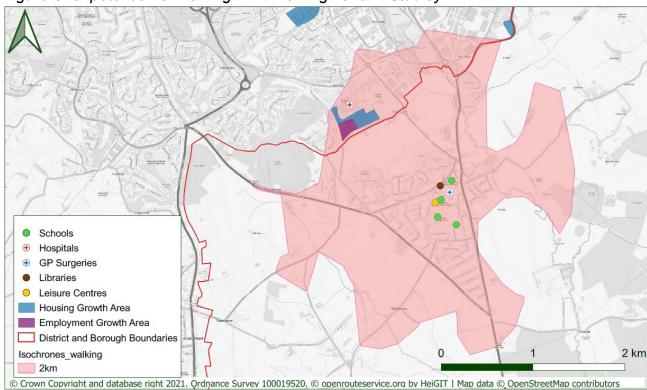


Figure S18: potential for walking: 2km walking zone in Stratford-upon-Avon





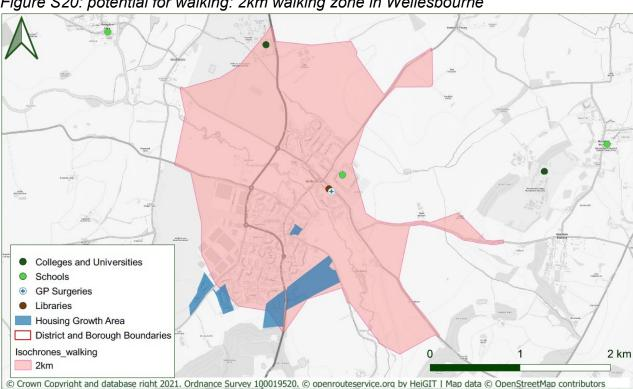


Figure S20: potential for walking: 2km walking zone in Wellesbourne

Potential for walking - towpaths

The Warwickshire Towpaths Transport Strategy was produced by consultants TTC in 2023 to inform the delivery of the Warwickshire Waterways Strategy. The Transport Strategy reviewed the current condition of towpaths across the county and assessed specific areas (within a catchment area of 800m from key settlements) with propensity to attract and support an increase in users.

The Stratford-upon-Avon Canal was assessed for walking and scored as high priority. Improved signing to key destinations was proposed.

Potential for walking – town centres

Recent feasibility studies for Stratford-upon-Avon and Shipston-on-Stour town centres have reviewed options for place-making and movement of people, including opportunities to provide more space for pedestrians.

Proposals for walking infrastructure

The information gathered on collisions, barriers and walking trip generators, together with feedback from local people, has been used to highlight areas of focus for further investigation of walking infrastructure improvements. Although the focus is on the principal towns, this does not preclude other walking improvements from being progressed, particularly in association with new developments, wider safety measures, highway works or leisure and tourism projects.

Some combined walking and cycling improvements (such as traffic-free paths and new bridges) are also listed in the cycling infrastructure plans).

Figure S21 and Table S6 provide a high level overview of proposals for walking infrastructure in the District of Stratford-on-Avon comprising:

- Active Travel Zones (Z) walking-focussed interventions in areas of highest
 pedestrian and cycle activity such as town centres. They are likely to be a
 combination of the prestige walking zone and primary walking route
 categories identified in the Council's footway hierarchy (Table S3). Typical
 measures in these areas will include footway widening, pedestrian crossing
 facilities, public space improvements, seating and planting, waymarking and
 cycle parking, supported by slower speed limits and car parking management.
- Walking (and cycling) routes in the main towns to enable walking for everyday trips. These are similar to the secondary walking routes in the Council's footway hierarchy (Table S3). However, they may also include new and upgraded footways and paths within, or linking to, new developments that are likely to generate a significant number of new walking trips. More details for these routes in Stratford and Southam are shown on the cycling network maps (Figures S26 and S27)
- Walking (and cycling) routes in rural areas and/or within open spaces across
 the county (X). These are primarily leisure routes and include a mix of canal
 towpaths, country park paths, greenways, footpaths and bridleways.
 Improvements to accommodate horse-riding will be considered where
 possible.

Accessibility improvements will be an integral part of new walking infrastructure, including step-free paths, removal of barriers, wider pavements, tactile surfaces, markings and safer crossings.

For potential schemes identified in Figure S21 and Table S6, some will be delivered by third parties such as developers, District Council or HS2. Where potential schemes are promoted by Warwickshire County Council, next steps will include analysing relevant data, carrying out walking audits and commissioning surveys, feasibility studies and/or concept designs. Walking audits will be based on the core design principles (Coherence, Directness, Safety, Comfort and Attractiveness) and use latest guidance and toolkits such as the 'Healthy Streets Design Check'.

Active Travel Zones will be integrated with other town centre and village centre regeneration projects (such as the <u>Stratford-upon-Avon town centre improvement proposals</u>).

Figure S21 also shows existing walking and cycling routes, canal towpaths and indicative alignments for all public rights of way (footpaths, bridleways, restricted byways and byways open to all traffic) For legal information on rights of way, the <u>definitive map</u> should be used.

Section 1 of this LCWIP provides an illustration of types of measures that will be considered as part of walking improvements. In addition to specific pedestrian infrastructure such as footways, crossings and waymarking, consideration will also be given to other measures such as the removal of barriers, lowering of speed limits, introduction of traffic calming and parking restrictions, reallocation of road space and the establishment of school streets, quiet lanes and low traffic neighbourhoods.

Figure S21: Proposals for walking infrastructure in the District of Stratford-on-Avon

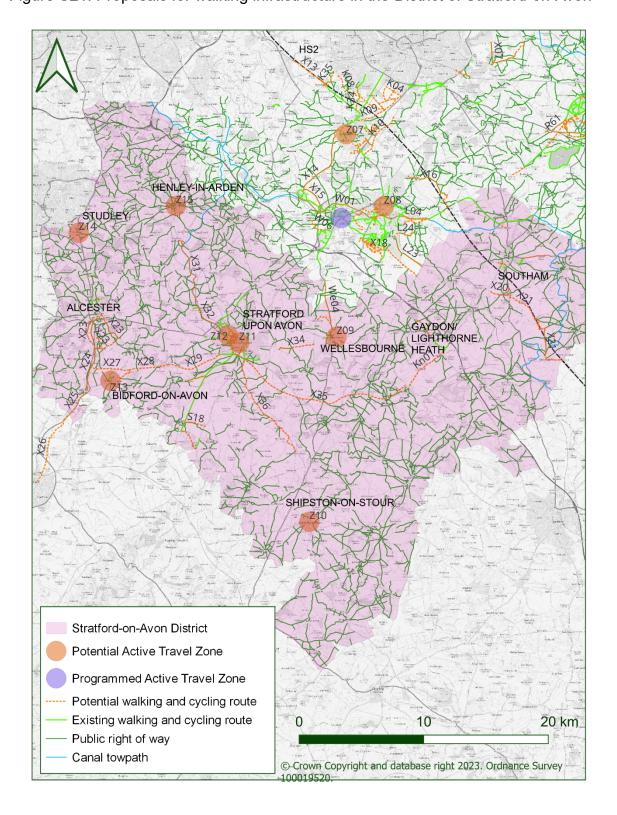


Table S6: Proposals for walking infrastructure in the District of Stratford-on-Avon

Ref	Scheme	Туре
	Programmed schemes	•
	A3400 Shipston Road (Rosebird Centre)	Footway/ cycle track adjacent to road
	A422 Alcester Road - extension to Wildmoor	Footway/ cycle track adjacent to road
	A423 Banbury Road/ Southam Rd (Southam to Ladbroke)	Footway/ cycle track adjacent to road
	Stratford Greenway (Long Marston - Stratford)	Multi user traffic-free route
	Potential schemes	
	Stratford-upon-Avon	(Please see Fig S26 for details)
Z11	Stratford town centre	Active Travel Zone
Z12	Canal quarter	Active Travel Zone
S03	Hamlet Way and Masons Road links (Canal Quarter)	Path/ cycle track through open space and foot/ cycle bridge
S04	Brunel Way/ Western Road/ Maybrook Road (Canal Qtr)	Path/ cycle track through open space and foot/ cycle bridge
S09	South Stratford - town centre (new River Avon footbridge)	Path/ cycle track through open space and foot/ cycle bridge
S12	Leisure Centre Link	Path/ cycle track through open space
S14	A4390/ B439 Evesham Road/ Broad Walk junction improvements	Footway/ cycle track adjacent to road and crossing
S16	Path, Avonmeadow Close to Lucy's Mill Bridge	Path/ cycle track through open space
S17	Riverside project, southern section	Path/ cycle track through open space
S18	Long Marston Airfield connections (including to Stratford Greenway)	Footway/ cycle track adjacent to road, path/ cycle track through open space and on-carriageway cycle route
S19	Meon Vale Greenway	Path/ cycle track through open space
	Alcester	
Ar02	Alcester disused railway path (Hertford Road - Adams Close)	Path/ cycle track through open space
	Bidford-on-Avon	
Z13	B439 Tower Hill, Bidford	Active Travel Zone
Bd01	B439 Stratford Road (Bidford- on-Avon - Health Centre)	Footway/ cycle track adjacent to road
	Henley-in-Arden	
Z15	A3400 Henley High Street	Active Travel Zone
	Kineton	

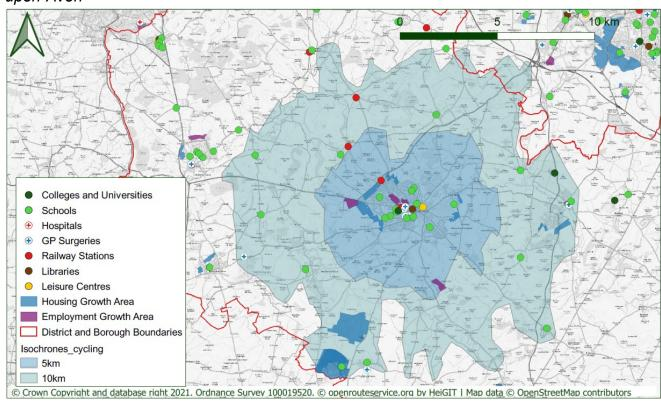
Ref	Scheme	Туре
Kn01	Southam Road/ Kineton Road (Kineton - Chadshunt - Gaydon)	Path/ cycle track through open space
Kn02	Admiral Cowan Way, The Willows, Kineton	Path/ cycle track through open space
	Shipston-on-Stour	
Z10	Shipston Town Centre	Active Travel Zone
	Southam	(Please see Fig S27 for details)
Sm05	A425 Leamington Road	Footway/ cycle track adjacent to road
Sm06	B4451 Kineton Road (Leamington Road to Northfield Road)	Footway/ cycle track adjacent to road
Sm10	A425 Daventry Road (Southam - Napton)	Footway/ cycle track adjacent to road
	Studley	
Z14	A435 Studley local centre	Active Travel Zone
	Wellesbourne	
Z09	B4086 Warwick Road and Church Street, Wellesbourne	Active Travel Zone
We01	Wellesbourne A429 crossing points	Footway/ cycle track adjacent to road and crossing
We02	A429 Warwick Road (Wellesbourne - Campus)	Footway/ cycle track adjacent to road
We03	Wellesbourne Campus	Path/ cycle track through open space and on-carriageway route
	Cross-county routes	
X19	Lias Line, extension to Model Village	Multi user traffic-free route
X21	HS2 Link: Wormleighton to Ladbroke	Multi user traffic-free route and on- carriageway cycle route
X22	HS2 Link: Claydon and Lower Boddington to Wormleighton	Multi user traffic-free route and on- carriageway cycle route
X23	Two Shires Greenway (Alcester - Wixford)	Multi user traffic-free route
X24	Two Shires Greenway (Wixford - Salford Priors)	Multi user traffic-free route
X25	Two Shires Greenway (Salford Priors - Harvington)	Multi user traffic-free route
X26	Two Shires Greenway (Harvington - Evesham)	Multi user traffic-free route
X27	Stratford to Bidford disused railway (Broom to Bidford Health Centre)	Multi user traffic-free route

Ref	Scheme	Туре
X28	Stratford to Bidford disused railway (Bidford Health Centre to Welford)	Multi user traffic-free route
X29	Stratford to Bidford disused railway (Welford to Stratford)	Multi user traffic-free route
X30	Bridleway (Stratford Greenway - Weston on Avon)	Multi user traffic-free route
X31	Stratford-upon-Avon Canal (Wootton Wawen - Wilmcote)	Towpath
X32	Stratford-upon-Avon Canal (Bishopton - Wilmcote)	Towpath
X34	Hunscote Lane	Multi user traffic-free route
X35	Stratford to Kineton disused railway	Multi user traffic-free route
X36	Tramway (Stratford - Newbold)	Multi user traffic-free route

4. Stratford-upon-Avon Cycling Infrastructure Plan

Potential for cycling – cycling zones

Figure S22: potential for cycling: 5km and 10km cycling zones around Stratford-upon-Avon



The map also shows key destinations, including sites identified for housing and employment growth, and existing journey attractors such as schools, health centres and railway stations and large employment sites. There are several locations within Figure S22 shows areas within 5km and 10km cycling distance of the centre of Stratford-upon-Avon. (5km equates to about 3miles and about 20 minutes travel time at a leisurely cycling speed).

Stratford District where significant residential growth is planned including to the south of Stratford, at Meon Vale and Long Marston Airfield, where over 3,500 homes have been proposed. This is beyond the 5km zone but within 10km of most of Stratford's key destinations.

Stratford District currently has multiple minor employment sites in locations outside of the main towns. In addition, there are large employment sites at Gaydon and Lighthorne Heath, home to international car manufacturers Aston Martin and Jaguar Land Rover. Located approximately equidistant from both Leamington Spa and Stratford-upon-Avon, there is potential to improve cycling connections, although links to Leamington Spa are being prioritised due to the larger potential workforce.

Figures S13 to S20 demonstrate that smaller towns in Stratford District are 'walkable'. Short journeys of under 2km are also suitable for cycling, particularly for trips across the towns and access to the new housing and employment areas on the periphery of these towns.

Potential for cycling – towpaths

The 2023 Warwickshire Towpaths Transport Strategy (part of the <u>Warwickshire Waterways Strategy</u>) reviewed the current condition of towpaths across the county and assessed specific areas (within a catchment area of 800m from key settlements) with propensity to attract and support an increase in users.

The Stratford-on-Avon Canal was assessed for cycling for the section between Wilmcote and Stratford. It was scored as high priority. The Strategy proposed that a section between Timothy's Bridge Road and A3400 Birmingham Road was promoted as an alternative to the on-road section of National Cycle Network Route 5.

Potential for cycling - travel demand (short trips)

In addition to mapping the potential cycling zones in Stratford-upon-Avon and key destinations within these, Warwickshire County Council commissioned Phil Jones Associates (PJA) to investigate potential for cycling by looking at corridors in the larger settlements and assessing the demand for short trips.

PJA used Mobile Network Data (MND) to identify current motorised vehicle trips under 5km. A move from motorised modes to active travel modes would translate into physical activity benefits and decongestion benefits, both valued by DfT's Transport Appraisal Guidance (TAG).

Growth factors were applied to adjust the 2016 MND to reflect growth in travel demand up to 2020. Two key residential developments (within 5km of each town) were also added to the modelling. Trips were distributed onto the Highway Network (including paths) using a Geographic Information Service (GIS) software programme.

A flow map (Figure S23) was then produced to illustrate the corridors where large numbers of short, motorised trips are currently being made, and helping to identify corridors with greatest potential for cycling.

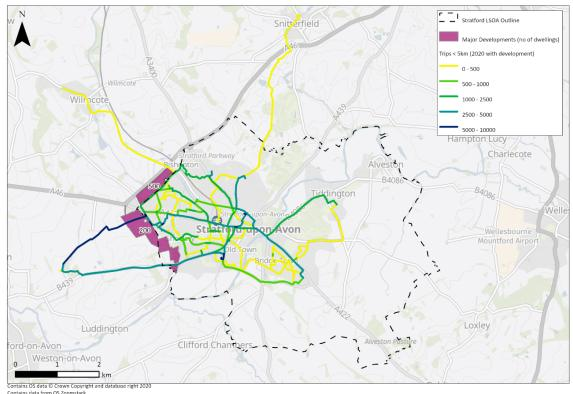


Figure S23: potential for cycling: short trips, Stratford-upon-Avon

Trips shown on the flow maps are the motorised vehicle trips under 5km, factored to 2020, representing the average motorised vehicle trips over a 24 hour period (midweek).

Study areas were based on Lower Level Super Output Areas (LSOA) used by Census. The centroid of each LSOA is based on the centre of population rather than the geographical centre which was used for 5km and 10km zones.

The LSOA bounding the study area to the west covers a large area, from Bishopton through Binton to Ardens Grafton, and includes Stratford-upon-Avon Parkway station. This will explain why there appears to be a large demand for short trips along the A439 corridor towards Binton, whereas this demand is more likely to be related to the trip ends at Bishopton, Stratford upon Avon Parkway, and the residential dwellings around the A46 / A422 junction.

However, it does provide evidence of the need to focus on the River Avon crossing in the centre of Stratford, and A422 Alcester Road connections.

Potential for cycling - travel demand (propensity to cycle)

The Propensity to Cycle Tool (PCT) is a strategic planning tool developed by the Department for Transport. It is used to identify areas where cycling is currently common (based on 2011 Census travel to work data) and to consider where cycling has the greatest potential to grow, based on different scenarios, including the Government target to double cycling in a decade. At a local scale there is scope to consider commuter cycling along specific corridors and to cautiously estimate future cyclists on the route network for different future scenarios.

Due to lower population numbers and residential density in parts of Warwickshire, the PCT tool needs to be used with caution. However, the PCT maps, together with the cycling zone and PJA short trips flow map, can help to focus on those areas with greatest cycling potential. Figure S24 is based on the Government Target (Equality) scenario to predict future cyclists on the local route networks in Stratford-upon-Avon.

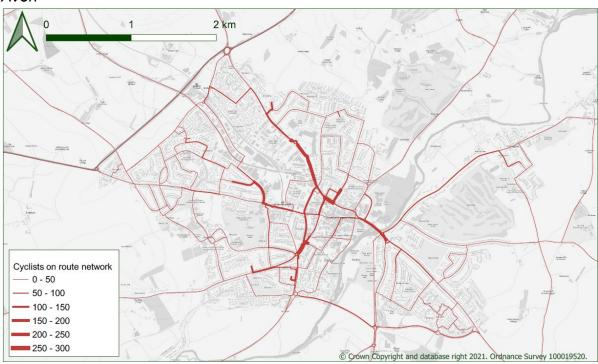


Figure S24 propensity to cycle (LSOA Government Target Equality): Stratford-upon-Avon

Although the PCT data does not account for location of new developments, the PCT map does reinforce the other evidence and community feedback by demonstrating the importance of the River Avon crossing, the A422 Alcester Road and the A3400 Birmingham Road.

Proposals for cycling infrastructure

Previous sections have summarised the information gathered on collisions, barriers and cycling trip generators in Stratford-on-Avon District, together with feedback from local people. This information, together with route audits and local network reports by Sustrans and Phil Jones Associates, travel demand analysis by Phil Jones Associates and outputs from the propensity to cycle tool, has been combined with the previous Task and Finish schemes, to create a long list of potential schemes and to identify possible measures to provide coherent, direct, safe, comfortable and attractive cycle routes.

The evidence suggests that there is greatest potential for modal shift to cycling for short journeys in the main town of Stratford-upon-Avon. However, this does not preclude other cycling improvements from being progressed. In particular, Stratford's unique place as an international tourist destination offers many opportunities to develop easy to use and safe cycling infrastructure for visitors to access local attractions and accommodation. The long list of schemes therefore includes a number of long-distance cycling (and walking) routes, which could provide safe and attractive places for exercise and exploration.

Figures S25 to S27 show indicative cycling networks for the Stratford-on-Avon District area and key towns of Stratford-upon-Avon and Southam. These plans are indicative of how local cycling networks could develop in the next 10 years. Routes within towns have been selected to help enable more cycling for everyday trips and/or to link with new developments that are likely to generate a significant number of new cycling trips. A number of cycling (and walking) routes in rural areas have also been identified. These cross-county routes include a mix of canal towpaths, country park paths, greenways, footpaths and bridleways. Improvements to accommodate horse-riding will be considered where possible.

The types of infrastructure, progress of schemes and pace of development will be subject to further prioritisation, modelling, feasibility, design work and consultation with local communities. Depending on scheme size, land ownership and availability of funding, walking and cycling projects may take 2-3 years from initial development, through to design and delivery.

Tables S6 to S9 list all the proposed schemes and indicate the types of infrastructure that could be introduced. These categories will help with initial cost estimates for schemes but are subject to further feasibility work. Section 1 of this LCWIP provides an illustration of types of measures that will be considered as part of cycling improvements. In addition to cycling-specific infrastructure such as cycle tracks and

cycle lanes, consideration will also be given to other measures such as the removal of barriers, lowering of speed limits, introduction of traffic calming and parking restrictions, reallocation of road space and the establishment of school streets and quiet lanes. The design of cycling improvements will include assessments of lighting and speed limits, and investigate scope for waymarking, cycle parking and automatic cycle counters.

Tables S6 to S9 also show status of schemes, in terms of whether they already have dedicated funding and are programmed for delivery, or remain as potential opportunities. Proposed schemes include upgrades of existing facilities as well as new infrastructure.

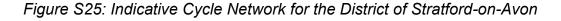
A 'programmed' scheme is an infrastructure scheme with allocated funding, where design work is well progressed. However, it may require additional funding and further design work and could be paused to allow for better co-ordination with other local projects or additional community input.

A '**potentia**l' scheme is an infrastructure scheme where an opportunity has been identified though the LCWIP information gathering and consultation process.

For potential schemes being promoted by Warwickshire County Council (i.e. not considered as the responsibility of a third party), next steps will include analysing relevant data, undertaking cycle reviews and commissioning surveys and feasibility studies or concept designs. Cycle reviews, feasibility and design work will be based on the core design principles (Coherence, Directness, Safety, Comfort and Attractiveness) and use latest guidance such as the LTN1/20.

For potential schemes that are considered as third party responsibility, planning applications and partners' scheme designs will continue to be monitored, to ensure that they connect with the existing and proposed network, and meet local and national design standards.

Section 3 of this LCWIP provides more detail on the prioritisation of schemes and possible timescales for delivery.



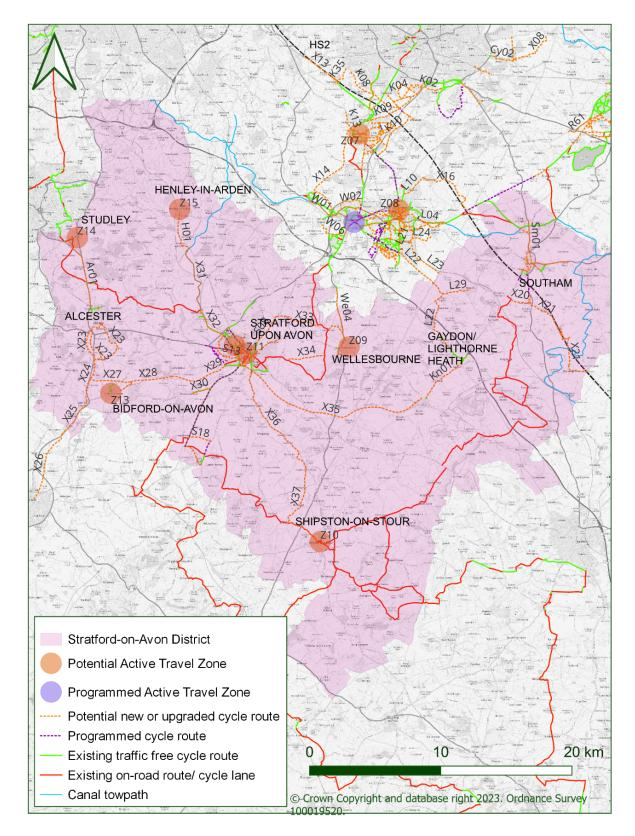


Table S7: Proposed cross-county routes

Ref	Cross-county routes	Туре
	Potential schemes	
X19	Lias Line, extension to Model Village	Multi user traffic-free route
X20	Deppers Bridge to Ladbroke	On-carriageway cycle route
X21	HS2 Link: Wormleighton to Ladbroke	Multi user traffic-free route and on-carriageway cycle route
X22	HS2 Link: Claydon and Lower Boddington to Wormleighton	Multi user traffic-free route and on-carriageway cycle route
X23	Two Shires Greenway (Alcester - Wixford)	Multi user traffic-free route
X24	Two Shires Greenway (Wixford - Salford Priors)	Multi user traffic-free route
X25	Two Shires Greenway (Salford Priors - Harvington)	Multi user traffic-free route
X26	Two Shires Greenway (Harvington - Evesham)	Multi user traffic-free route
X27	Stratford to Bidford disused railway (Broom to Bidford Health Centre)	Multi user traffic-free route
X28	Stratford to Bidford disused railway (Bidford Health Centre to Welford)	Multi user traffic-free route
X29	Stratford to Bidford disused railway (Welford to Stratford)	Multi user traffic-free route
X30	Bridleway (Stratford Greenway - Weston on Avon)	Multi user traffic-free route
X31	Stratford-upon-Avon Canal (Wootton Wawen - Wilmcote)	Towpath
X32	Stratford-upon-Avon Canal (Bishopton - Wilmcote)	Towpath
X33	Ryon Hill - Hampton Lucy	Footway/ cycle track adjacent to road and on-carriageway cycle route
X34	Hunscote Lane	Multi user traffic-free route
X35	Stratford to Kineton disused railway	Multi user traffic-free route
X36	Tramway (Stratford - Newbold)	Multi user traffic-free route
X37	Tramway (Newbold - Shipston)	On-carriageway cycle route



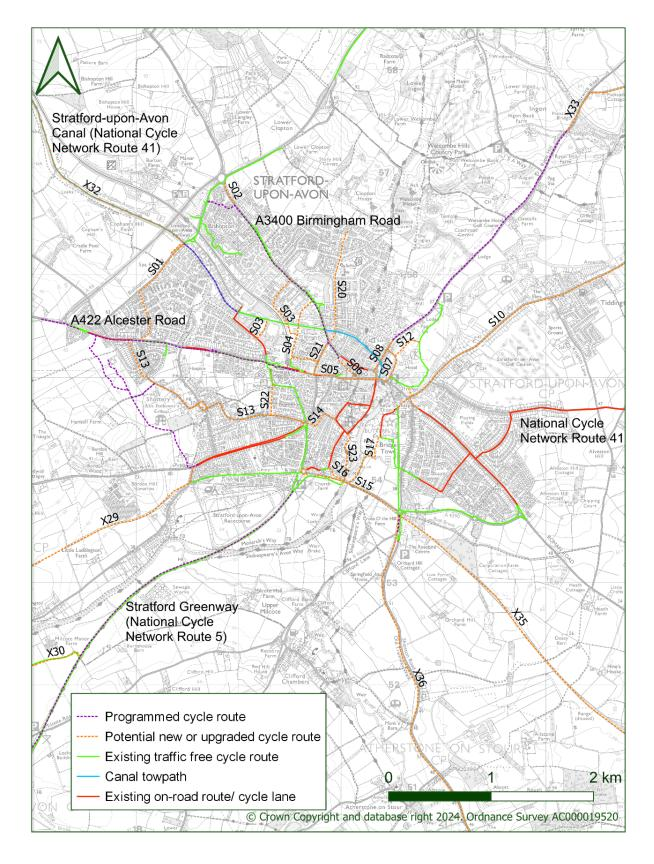


Table S8: Proposed cycle schemes in Stratford-upon-Avon

Ref	Stratford-upon-Avon	Type of route
1101	Programmed schemes	Type of route
	A3400 Shipston Road	
	(Rosebird Centre)	Footway/ cycle track adjacent to road
	A422 Alcester Rd (Railway	Footway/ cycle track adjacent to road and
	Station - Hathaway Green)	on-carriageway route
	A422 Alcester Road - extension to Wildmoor	Footway/ cycle track adjacent to road
	A439 Warwick Road	Footway/ cycle track adjacent to road
	Stratford Greenway (Long Marston - Stratford)	Multi user traffic-free route
	Stratford-upon-Avon Canal (urban section)	Towpath
	Potential schemes	
S01	Bishopton connections	Footway/ cycle track adjacent to road and on-carriageway route
S02	A3400 Birmingham Road (Bishopton to A46)	Footway/ cycle track adjacent to road
S03	Hamlet Way and Masons Road links (Canal Quarter)	Path/ cycle track through open space and foot/ cycle bridge
S04	Brunel Way/ Western Road/ Maybrook Road (Canal Qtr)	Path/ cycle track through open space and foot/ cycle bridge
S05	A422 Alcester Road/ Greenhill Street (town centre)	Footway/ cycle track adjacent to road
S06	Town centre links	On-carriageway cycle route and crossing
S07	A3400 Bridgeway: Stratford Leisure Centre cycle access	Footway/ cycle track adjacent to road
S08	A429 Warwick Road (Stratford town centre)	Footway/ cycle track adjacent to road
S09	South Stratford - town centre (new River Avon footbridge)	Path/ cycle track through open space and foot/ cycle bridge
S10	B4086 Tiddington Road (Stratford - Tiddington)	Footway/ cycle track adjacent to road and on-carriageway route
S11	A422 Banbury Road	On-carriageway cycle route
S12	Leisure Centre Link	Path/ cycle track through open space
S13	Shottery - town centre	Footway/ cycle track adjacent to road, on- carriageway route and crossing
S14	A4390/ B439 Evesham Road/ Broad Walk junction improvements	Footway/ cycle track adjacent to road and crossing
S15	A4390 Seven Meadows Road	On-carriageway cycle route
S16	Path, Avonmeadow Close to Lucy's Mill Bridge	Path/ cycle track through open space

Ref	Stratford-upon-Avon	Type of route
S17	Riverside project, southern section	Path/ cycle track through open space
S18	Long Marston Airfield connections (including to Stratford Greenway)	Footway/ cycle track adjacent to road, path/ cycle track through open space and on-carriageway cycle route
S19	Meon Vale Greenway	Path/ cycle track through open space
S20	Clopton Road	On-carriageway cycle route
S21	Arden Street	On-carriageway cycle route
S22	The Willows	On-carriageway cycle route
S23	Mill Lane	On-carriageway cycle route

Figure S27: Indicative Cycle Network for Southam

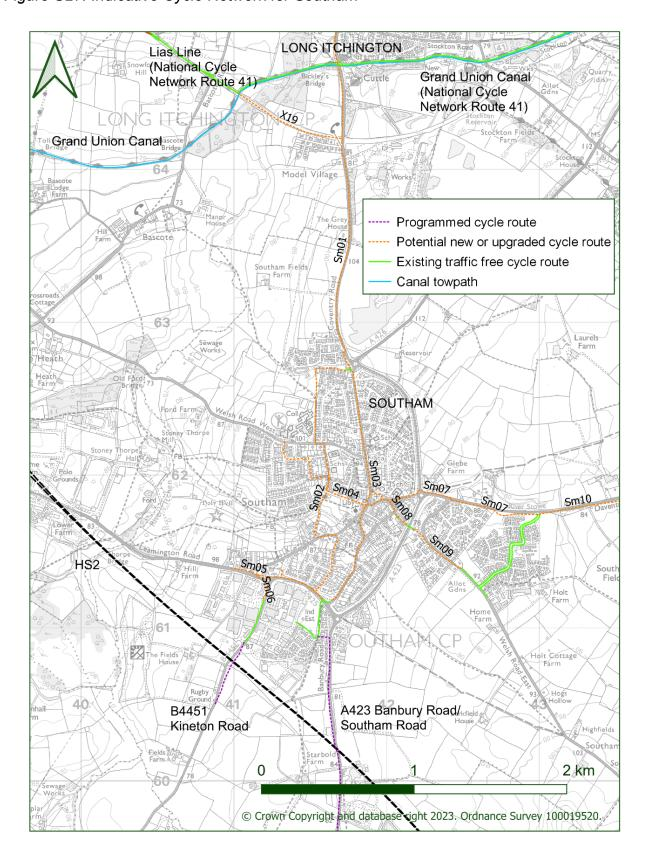


Table S9: Proposed cycle schemes in Southam

Ref	Southam	Туре
	Programmed schemes	
	A423 Banbury Road/ Southam Rd (Southam to Ladbroke)	Footway/ cycle track adjacent to road
	B4451 Kineton Road (south of Southam)	Footway/ cycle track adjacent to road
	Potential schemes	
Sm01	A423 Southam Road (Long Itchington - Southam)	Footway/ cycle track adjacent to road
Sm02	Southam North-South route (western side)	Footway/ cycle track adjacent to road, path/ cycle track through open space and on- carriageway cycle route
Sm03	Southam North-South route (old main road)	Footway/ cycle track adjacent to road and on-carriageway route
Sm04	Southam West Route (College to High Street)	Footway/ cycle track adjacent to road, path/ cycle track through open space and on- carriageway cycle route
Sm05	A425 Leamington Road	Footway/ cycle track adjacent to road
Sm06	B4451 Kineton Road (Leamington Road to Northfield Road)	Footway/ cycle track adjacent to road
Sm07	A425 Daventry Road (between bypass and Spitfire Road)	Footway/ cycle track adjacent to road and crossing
Sm08	Southam East Route (Pound Way to High Street)	Path/ cycle track through open space and on-carriageway route
Sm09	Welsh Road East (between bypass and Spitfire Road)	Footway/ cycle track adjacent to road and crossing
Sm10	A425 Daventry Road (Southam - Napton)	Footway/ cycle track adjacent to road

Table S10: Proposed cycle schemes in other towns

Ref	Potential schemes	Туре
	Alcester	
Ar01	A435 Studley - Coughton - Alcester	Footway/ cycle track adjacent to road
Ar02	Alcester disused railway path (Hertford Road - Adams Close)	Path/ cycle track through open space
	Bidford-on-Avon	
Bd01	B439 Stratford Road (Bidford-on- Avon - Health Centre)	Footway/ cycle track adjacent to road
	Henley-in-Arden	
H01	A3400 Henley-in-Arden - Wootton Wawen	Footway/ cycle track adjacent to road
	Kineton	
Kn01	Southam Road/ Kineton Road (Kineton - Chadshunt - Gaydon)	Path/ cycle track through open space
Kn02	Admiral Cowan Way, The Willows, Kineton	Path/ cycle track through open space
	Wellesbourne	
We01	Wellesbourne A429 crossing points	Footway/ cycle track adjacent to road and crossing
We02	A429 Warwick Road (Wellesbourne - Campus)	Footway/ cycle track adjacent to road
We03	Wellesbourne Campus	Path/ cycle track through open space and on-carriageway route
We04	Wellesbourne Campus - Barford	Footway/ cycle track adjacent to road